



WESTCHESTER COUNTY

INDIAN POINT EMERGENCY GUIDE

Be Prepared for an Emergency at the Indian Point Nuclear Power Plant Llame al 211 para obtener este folleto en español

What is Radiation?

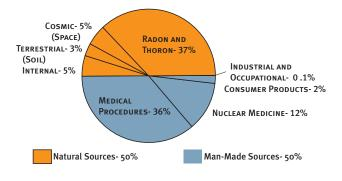
Radiation is energy, such as heat, light or radio waves, which moves through space or matter at high speed. It can be easily detected and measured using specialized instruments. In very large amounts, radiation can damage living cells.

Radiation comes from many natural and common manmade sources. Radiation from the sun and stars, radon from bedrock, radioactive elements in the foods we eat and materials we use to build our homes all come from natural sources. These natural forms of radiation are part of what is called background radiation.

Man-made radiation comes from sources such as X-rays, other medical procedures, microwave ovens and electric power plants.

The effect of radiation on the human body is measured in units called millirems. The average background radiation exposure in this area is about 600 millirems per year. About 50% of exposure to radiation in the U.S. comes from natural sources; the other 50% comes from man-made sources.

Sources of Radiation Exposure in the United States



Source: NCRP Report No. 160 (2009)

The information in this booklet is updated periodically. Visit https://emergencyservices.westchestergov.com/indian-point or the App below for updated information.



Keyword: R U Ready or Indian Point

How would I be notified of an emergency at Indian Point?

Special emergency sirens that produce a continuous, four-minute tone would alert people within ten miles of Indian Point to tune to an Emergency Alert System (EAS) station for information about an emergency at Indian Point. If you hear the continuous, four-minute tone, listen to one of the EAS stations listed in this booklet for official information on what you should do. These sirens are tested periodically throughout the year. Siren tests are announced in advance through local news media. In addition to the sirens, the county and New York State have communications systems which use e-mail alerting, text messaging, and/or phone messaging to contact the public in an emergency.

> Anyone can sign up for NY-Alert online at https://alert.ny.gov

How would I find out what I should do in an emergency?

Officials would use the Emergency Alert System (EAS) radio and television stations to provide information and instructions to the public. EAS stations in this area are listed on the next page. These stations would be the official source of information during an emergency.

Different areas could be directed to take different actions, so instructions will be provided in terms of the communities or areas within 10 miles of Indian Point. These areas are shown in the map attached to this booklet. Find your location on the map and listen carefully for information concerning your area.

Tune in for information

If you hear the emergency sirens, tune in your radio or TV to an Emergency Alert System (EAS) station for further information.

Remember: The sounding of the sirens is not a signal to take any actions other than to listen to your radio or TV EAS station.

EAS Stations

Primary	y eas	Radio	Station	s for the H	ludson	Valley
WLNA	1420	AM		WHUD	100.7	FM

Emergency information will also be carried on the following stations:

AM Radio		Televisio	ı
WOR 710	AM	WCBS	CH 2
WABC 770	AM	WNBC	CH 4
WCBS 880	AM	WNYW	CH 5
WINS 1010	AM	WABC	CH 7
FM Radio		News 12	Hudson Valley
WRPJ 88.9	FM		
WOSR 91.7	FM		
WNYC 93.9	FM		
WJGK 103.1	FM		

Note: All radio stations operate 24/7.

What might I be instructed to do?

You could be instructed to shelter-in-place, to evacuate, to take potassium iodide (KI) or to take no action. Officials would base any emergency instructions on the situation at Indian Point and where people are most likely to be affected. People in one area might need to take one action, while people in another area might take a different action or no action at all.

In all cases, avoid using telephones and cell phones to prevent overloading the system and interfering with emergency use.

Use the Emergency Supplies Checklist on the back of the attached map to help prepare your family plan in case you need to Shelter-in-Place or Evacuate.

Shelter-in-Place

If your area is instructed to shelter-in-place, you should remain indoors and limit the ways outside air can enter. You should:

- Keep family and pets inside
- Close windows and doors
- Turn off air conditioners and ventilation systems
- Extinguish fires in fireplaces and close dampers
- · Listen to radio or TV for emergency information

Evacuation

Evacuation is a protective action strategy involving the orderly movement of people away from an actual or potential hazard. If your area is instructed to evacuate, you should gather the things you would need for a three-day stay and leave promptly.

Where should I go if I have to evacuate?

You should go to the home of a friend or relative or other location outside the 10-mile area around Indian Point using the timeliest route. If you do not have another place to go, you can go to the Reception Center assigned to your area using the routes shown on the attached map. Temporary shelters will be available for those who need a place to stay.

If there has been a release of radioactive materials from Indian Point, monitoring and decontamination will be available at Reception Centers.

In an evacuation:

- Be certain that your area is one being ordered to evacuate. *Do not evacuate unnecessarily.*
- Remain calm, but act promptly
- Do not use the telephone to avoid overloading the system
- Contact neighbors directly to ensure they are aware of the emergency instructions
- Offer a ride to anyone you know who might not have a car
- Close windows and vents in your car and do not use the air conditioning until you have left the area
- Take one dose of Potassium lodide (KI) if instructed to do so

Bring with you:

- clothing and blankets or sleeping bags
- prescription medicines
- personal items such as shaving kits, soap and cosmetics
- formula and other supplies for children and infants
- your checkbook, credit cards, cash and important papers

For More Information on Family Preparedness, visit www.ready.gov

What if I need a ride?

Try to get a ride with a nearby friend or neighbor. If you cannot get a ride, free emergency buses will pick up passengers along the routes near your location and take them to the Reception Center for your area. Bus routes are shown on the Westchester County Bus Routes tab of this booklet.

WHAT IS POTASSIUM IODIDE (KI)?

Potassium iodide is an over-the-counter medication that can block radioactive iodine from entering the thyroid gland if there were a serious emergency involving a large release of radioactive material. Potassium iodide is often referred to by its chemical abbreviation, KI.

If Emergency Alert System (EAS) messages direct people in your area to take potassium iodide, follow the instructions on the packaging, or those provided in the EAS message.

During an evacuation, potassium iodide is available at the four Reception Centers and two KI Distribution Points (See map at back of booklet for locations).

Most schools in the Emergency Planning Zone (EPZ) have a supply of KI for their students and staff. Check with your schools' administrator for specifics.

Many childcare facilities in the Emergency Planning Zone have a supply of KI for their children and staff. Check with your facility's administrator for specifics.

You and your family may obtain KI prior to any emergency from your municipality or from Westchester County at the following locations:

Village of Briarcliff

Municipal Building 1111 Pleasantville Rd. Briarcliff Manor, NY 914-941-4800

Town of Cortlandt Town Hall 1 Heady Street Cortlandt Manor, NY 914-734-1000

Village of Croton-on-Hudson

Municipal Building 1 Van Wyck St. Croton-on-Hudson, NY 914-271-4781

Town of New Castle

Town Clerks Office, Town Hall 200 South Greeley Ave. Chappaqua, NY 914-238-4771/4772

Town and Village of Ossining

Town Hall/Town Clerk 16 Croton Ave. Ossining, NY 914-762-8428

Town of Somers Supervisors Office, Town Hall 335 Route 202 Somers, NY 914-277-3637

City of Peekskill

OEM/Peekskill Police 2 Nelson Avenue Peekskill, NY Call ahead, 914-862-1415

Town of Yorktown

John C. Hart Memorial Library 1130 East Main Street Shrub Oak, NY 10588 914-245-5262

Westchester County Department of Emergency Services Main Office

4 Dana Road Valhalla, NY 914-231-1850

Village of Buchanan Village Hall 236 Tate Avenue

Buchanan, NY 914-737-1033

Potassium iodide is also available for purchase at many pharmacies.

Recommended Doses of KI for Different Risk Groups

	KI dose (mg)	# ml liquid (65 mg/ml)	# of 65 mg tablets	# of 130 mg tablets
Adults over 40 yrs				
Adults over 18 through 40 yrs	130	2	2	1
Pregnant or lactating women				
Adolescents over 12 through 18 yrs who weigh at least 150 pounds	130	2	2	1
Adolescents over 12 through 18 yrs who weigh less than 150 pounds	65	1	1	1/2
Children over 3 through 12 yrs	65	1	1	1/2
Over 1 month through 3 years	32	1/2	1/2	USE KI ORAL SOLUTION
Birth through 1 month	16	1/4	USE KI ORAL SOLUTION	USE KI ORAL SOLUTION

Source: US FDA, 2016

For more information on KI, visit Centers for Disease Control and Prevention www.emergency.cdc.gov/radiation/ki.asp

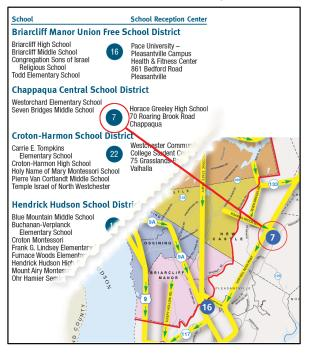
What if my children are in school?

Officials may relocate children in schools to assigned school reception centers as a precautionary measure, even if there is no evacuation of the general public. Staff have been trained and will travel with students to these school reception centers. Parents and guardians can pick up their children from these school reception centers. Please check with your child's school or childcare facility to learn more about relocation planning and parental pick-up plans.

The list on the back of the map in this booklet shows the assigned school reception centers for each school within ten miles of Indian Point.

If your child or children are in a day care, nursery school, after-school programs or other settings located within the EPZ, they are subject to the same emergency procedures as public and private schools. Check with their provider on emergency plans for their location.

How to Locate Your School Reception Center



Westchester County Evacuation Bus Routes

If you do not have your own transportation out of the area, you can ride one of the buses provided to take you to a Reception Center or arrange a ride with a neighbor. Following is a list of evacuation bus routes and stops in Westchester County. If residents of your area are advised to evacuate, locate the nearest bus stop. You will be advised over the EAS when the buses will begin picking up.

Stop Location

Community

Chappaqua Rd @ N State Rd	Briarcliff Manor
Long Hill Rd E @ Beech Hill Rd	Briarcliff Manor
Long Hill Rd E @ Cedar Dr W	Briarcliff Manor
Long Hill Rd E @ Cedar Dr E	Briarcliff Manor
Long Hill Rd W @ Law Rd	Briarcliff Manor
Long Hill Rd W @ Sleepy Hollow Rd	Briarcliff Manor
Long Hill Rd W @ Wilderness Way / Aspinwall Rd	Briarcliff Manor
N State Rd @ NY-9A	Briarcliff Manor
N State Rd @ Winterberry Ln	Briarcliff Manor
NY-9A @ Chappaqua Rd	Briarcliff Manor
Old Briarcliff Rd @ Central Dr	Briarcliff Manor
Old Briarcliff Rd @ Central Dr W	Briarcliff Manor
Pine Rd @ Shadow Tree Ln	Briarcliff Manor
Pleasantville Rd @ School Rd	Briarcliff Manor
Pleasantville Rd @ S State Rd	Briarcliff Manor
Pleasantville Rd @ Ingham Rd	Briarcliff Manor
Pleasantville Rd @ Buckhout Rd	Briarcliff Manor
Pleasantville Rd @ Briarcliff High School	Briarcliff Manor
Pleasantville Rd @ Poplar Rd	Briarcliff Manor
Pleasantville Rd @ Ramapo Rd	Briarcliff Manor
Scarborough Rd @ Shadow Brook Ln	Briarcliff Manor
Scarborough Rd @ Old Briarcliff Rd	Briarcliff Manor
US-9 / Albany Post Rd @ Revolutionary Rd	Briarcliff Manor
US-9 / Albany Post Rd @ River Rd	Briarcliff Manor
US-9 / Albany Post Rd @ River Rd Washburn Rd @ Summerland Ln	Briarcliff Manor Briarcliff Manor
Washburn Rd @ Summerland Ln	Briarcliff Manor
Washburn Rd @ Summerland Ln Tate Ave @ Westchester Ave	Briarcliff Manor Buchanan
Washburn Rd @ Summerland Ln	Briarcliff Manor
Washburn Rd @ Summerland Ln Tate Ave @ Westchester Ave Westchester Ave @ 1st St	Briarcliff Manor Buchanan Buchanan
Washburn Rd @ Summerland Ln Tate Ave @ Westchester Ave Westchester Ave @ 1st St #181 Sprout Brook Rd	Briarcliff Manor Buchanan Buchanan Cortlandt
Washburn Rd @ Summerland Ln Tate Ave @ Westchester Ave Westchester Ave @ 1st St #181 Sprout Brook Rd #120 Quaker Bridge Rd	Briarcliff Manor Buchanan Buchanan Cortlandt Cortlandt
Washburn Rd @ Summerland Ln Tate Ave @ Westchester Ave Westchester Ave @ 1st St #181 Sprout Brook Rd #120 Quaker Bridge Rd Cobblestone Ln @ N 2nd St	Briarcliff Manor Buchanan Buchanan Cortlandt Cortlandt Cortlandt
Washburn Rd @ Summerland Ln Tate Ave @ Westchester Ave Westchester Ave @ 1st St #181 Sprout Brook Rd #120 Quaker Bridge Rd Cobblestone Ln @ N 2nd St Conklin Ave @ US-6 / Main St	Briarcliff Manor Buchanan Buchanan Cortlandt Cortlandt
Washburn Rd @ Summerland Ln Tate Ave @ Westchester Ave Westchester Ave @ 1st St #181 Sprout Brook Rd #120 Quaker Bridge Rd Cobblestone Ln @ N 2nd St Conklin Ave @ US-6 / Main St Croton Ave @ Furnace Dock Rd	Briarcliff Manor Buchanan Buchanan Cortlandt Cortlandt Cortlandt Cortlandt Cortlandt
Washburn Rd @ Summerland Ln Tate Ave @ Westchester Ave Westchester Ave @ 1st St #181 Sprout Brook Rd #120 Quaker Bridge Rd Cobblestone Ln @ N 2nd St Conklin Ave @ US-6 / Main St	Briarcliff Manor Buchanan Buchanan Cortlandt Cortlandt Cortlandt Cortlandt Cortlandt Cortlandt
Washburn Rd @ Summerland Ln Tate Ave @ Westchester Ave Westchester Ave @ 1st St #181 Sprout Brook Rd #120 Quaker Bridge Rd Cobblestone Ln @ N 2nd St Conklin Ave @ US-6 / Main St Croton Ave @ Furnace Dock Rd Croton Ave @ Apple Hill Dr	Briarcliff Manor Buchanan Buchanan Cortlandt Cortlandt Cortlandt Cortlandt Cortlandt Cortlandt Cortlandt Cortlandt
Washburn Rd @ Summerland Ln Tate Ave @ Westchester Ave Westchester Ave @ 1st St #181 Sprout Brook Rd #120 Quaker Bridge Rd Cobblestone Ln @ N 2nd St Conklin Ave @ US-6 / Main St Croton Ave @ Furnace Dock Rd Croton Ave @ Apple Hill Dr Furnace Dock Rd @ Brook Ln	Briarcliff Manor Buchanan Buchanan Cortlandt Cortlandt Cortlandt Cortlandt Cortlandt Cortlandt Cortlandt Cortlandt Cortlandt Cortlandt
Washburn Rd @ Summerland Ln Tate Ave @ Westchester Ave Westchester Ave @ 1st St #181 Sprout Brook Rd #120 Quaker Bridge Rd Cobblestone Ln @ N 2nd St Conklin Ave @ US-6 / Main St Croton Ave @ Furnace Dock Rd Croton Ave @ Apple Hill Dr Furnace Dock Rd @ Brook Ln Furnace Dock Rd @ Cross Rd Furnace Dock Rd @ Furnace Brook Dr	Briarcliff Manor Buchanan Buchanan Cortlandt Cortlandt Cortlandt Cortlandt Cortlandt Cortlandt Cortlandt Cortlandt Cortlandt Cortlandt Cortlandt
Washburn Rd @ Summerland Ln Tate Ave @ Westchester Ave Westchester Ave @ 1st St #181 Sprout Brook Rd #120 Quaker Bridge Rd Cobblestone Ln @ N 2nd St Conklin Ave @ US-6 / Main St Croton Ave @ Furnace Dock Rd Croton Ave @ Apple Hill Dr Furnace Dock Rd @ Brook Ln Furnace Dock Rd @ Cross Rd	Briarcliff Manor Buchanan Buchanan Cortlandt Cortlandt Cortlandt Cortlandt Cortlandt Cortlandt Cortlandt Cortlandt Cortlandt Cortlandt Cortlandt Cortlandt Cortlandt
Washburn Rd @ Summerland Ln Tate Ave @ Westchester Ave Westchester Ave @ 1st St #181 Sprout Brook Rd #120 Quaker Bridge Rd Cobblestone Ln @ N 2nd St Conklin Ave @ US-6 / Main St Croton Ave @ Furnace Dock Rd Croton Ave @ Apple Hill Dr Furnace Dock Rd @ Brook Ln Furnace Dock Rd @ Cross Rd Furnace Dock Rd @ Furnace Brook Dr Furnace Dock Rd @ Maple Ave	Briarcliff Manor Buchanan Buchanan Cortlandt Cortlandt Cortlandt Cortlandt Cortlandt Cortlandt Cortlandt Cortlandt Cortlandt Cortlandt Cortlandt Cortlandt Cortlandt Cortlandt Cortlandt
Washburn Rd @ Summerland Ln Tate Ave @ Westchester Ave Westchester Ave @ 1st St #181 Sprout Brook Rd #120 Quaker Bridge Rd Cobblestone Ln @ N 2nd St Conklin Ave @ US-6 / Main St Croton Ave @ Furnace Dock Rd Croton Ave @ Apple Hill Dr Furnace Dock Rd @ Brook Ln Furnace Dock Rd @ Cross Rd Furnace Dock Rd @ Furnace Brook Dr Furnace Dock Rd @ Maple Ave Furnace Dock Rd @ Valeria Condominium	Briarcliff Manor Buchanan Buchanan Cortlandt Cortlandt Cortlandt Cortlandt Cortlandt Cortlandt Cortlandt Cortlandt Cortlandt Cortlandt Cortlandt Cortlandt Cortlandt Cortlandt Cortlandt Cortlandt Cortlandt Cortlandt
Washburn Rd @ Summerland Ln Tate Ave @ Westchester Ave Westchester Ave @ 1st St #181 Sprout Brook Rd #120 Quaker Bridge Rd Cobblestone Ln @ N 2nd St Conklin Ave @ US-6 / Main St Croton Ave @ Furnace Dock Rd Croton Ave @ Apple Hill Dr Furnace Dock Rd @ Brook Ln Furnace Dock Rd @ Cross Rd Furnace Dock Rd @ Furnace Brook Dr Furnace Dock Rd @ Maple Ave Furnace Dock Rd @ Valeria Condominium Gabriel Dr @ Fairview Pl	Briarcliff Manor Buchanan Buchanan Cortlandt
Washburn Rd @ Summerland Ln Tate Ave @ Westchester Ave Westchester Ave @ 1st St #181 Sprout Brook Rd #120 Quaker Bridge Rd Cobblestone Ln @ N 2nd St Conklin Ave @ US-6 / Main St Croton Ave @ Furnace Dock Rd Croton Ave @ Apple Hill Dr Furnace Dock Rd @ Brook Ln Furnace Dock Rd @ Brook Ln Furnace Dock Rd @ Cross Rd Furnace Dock Rd @ Furnace Brook Dr Furnace Dock Rd @ Maple Ave Furnace Dock Rd @ Valeria Condominium Gabriel Dr @ Fairview Pl Gallows Hill Rd @ Kingston Ave	Briarcliff Manor Buchanan Buchanan Cortlandt
Washburn Rd @ Summerland Ln Tate Ave @ Westchester Ave Westchester Ave @ 1st St #181 Sprout Brook Rd #120 Quaker Bridge Rd Cobblestone Ln @ N 2nd St Conklin Ave @ US-6 / Main St Croton Ave @ Furnace Dock Rd Croton Ave @ Apple Hill Dr Furnace Dock Rd @ Brook Ln Furnace Dock Rd @ Brook Ln Furnace Dock Rd @ Cross Rd Furnace Dock Rd @ Furnace Brook Dr Furnace Dock Rd @ Maple Ave Furnace Dock Rd @ Valeria Condominium Gabriel Dr @ Fairview Pl Gallows Hill Rd @ Kingston Ave Highland Ave @ Old Albany Post Rd / Dogwood Rd	Briarcliff Manor Buchanan Buchanan Cortlandt
Washburn Rd @ Summerland Ln Tate Ave @ Westchester Ave Westchester Ave @ 1st St #181 Sprout Brook Rd #120 Quaker Bridge Rd Cobblestone Ln @ N 2nd St Conklin Ave @ US-6 / Main St Croton Ave @ Furnace Dock Rd Croton Ave @ Apple Hill Dr Furnace Dock Rd @ Brook Ln Furnace Dock Rd @ Brook Ln Furnace Dock Rd @ Cross Rd Furnace Dock Rd @ Furnace Brook Dr Furnace Dock Rd @ Maple Ave Furnace Dock Rd @ Valeria Condominium Gabriel Dr @ Fairview Pl Gallows Hill Rd @ Kingston Ave Highland Ave @ Old Albany Post Rd / Dogwood Rd Lafayette Ave @ Chapel Rd	Briarcliff Manor Buchanan Buchanan Cortlandt
Washburn Rd @ Summerland Ln Tate Ave @ Westchester Ave Westchester Ave @ 1st St #181 Sprout Brook Rd #120 Quaker Bridge Rd Cobblestone Ln @ N 2nd St Conklin Ave @ US-6 / Main St Croton Ave @ Furnace Dock Rd Croton Ave @ Apple Hill Dr Furnace Dock Rd @ Brook Ln Furnace Dock Rd @ Brook Ln Furnace Dock Rd @ Cross Rd Furnace Dock Rd @ Gross Rd Furnace Dock Rd @ Maple Ave Furnace Dock Rd @ Valeria Condominium Gabriel Dr @ Fairview Pl Gallows Hill Rd @ Kingston Ave Highland Ave @ Old Albany Post Rd / Dogwood Rd Lafayette Ave @ Chapel Rd Lexington Ave @ E Main St	Briarcliff Manor Buchanan Buchanan Cortlandt

Stop Location

Community

Stop Location	Community
Lexington Ave @ Lakeland Ave	Cortlandt
Lafayette Ave @ Maple Ave	Cortlandt
Lexington Ave @ Lawrence Dr	Cortlandt
Lexington Ave @ Morris Ln	Cortlandt
Maple Ave @ Croton Ave	Cortlandt
Maple Ave @ Furnace Woods Rd	Cortlandt
Maple Ave @ Hill and Dale Rd	Cortlandt
Montgomery Crossway @ Millington Rd	Cortlandt
Mount Airy Rd W @ Colabaugh Pond Rd	Cortlandt
Mount Airy Rd W @ Hollis Ln	Cortlandt
Mount Airy Rd E @ Oak Pl	Cortlandt
Mount Airy Rd E @ Pond Meadow Rd	Cortlandt
NY-9A / Albany Post Rd @ Crugers Station Rd /	
Memorial Dr	Cortlandt
NY-9A / Albany Post Rd @ Springvale Road	Cortlandt
NY-9A / Albany Post Rd @ Maiden Ln	Cortlandt
NY-9A / Albany Post Rd @ Furnace Dock Rd	Cortlandt
NY-9A / Albany Post Rd @ Baltic Pl	Cortlandt
NY-35 / US-202 / Crompond Rd @ Baron DeHirsh Rd	Cortlandt
NY-35 / US-202 / Crompond Rd @ Conklin Ave	Cortlandt
NY-35 / US-202 / Crompond Rd @ Croton Ave /	
Maple Row	Cortlandt
NY-35 / US-202 / Crompond Rd	
@ Hudson Valley Hospital Center	Cortlandt
NY-35 / US-202 / Crompond Rd @ Rick Ln	Cortlandt
NY-35 / US-202 / Crompond Rd @ Dimond Ave	Cortlandt
NY-35 / US-202 / Crompond Rd @ Locust Ave	Cortlandt
NY-129 / Yorktown Rd @ Batten Rd / Croton Dam Rd	Cortlandt
NY-129 / Yorktown Rd @ E Mt Airy Rd	Cortlandt
NY-9A / Albany Post Rd @ Laurel Hill Rd	Cortlandt
NY-129 / Yorktown Rd @ Croton Ave	Cortlandt
Oak St @ Oregon Rd	Cortlandt
Oregon Rd @ Gallows Hill Rd	Cortlandt
Oregon Rd @ Pump House Rd	Cortlandt
Oregon Rd @ Locust Ave	Cortlandt
Oregon Rd @ Durrin Ave	Cortlandt
Oregon Rd @ Varian Rd / Aberdeen Rd	Cortlandt
Pump House Rd @ Valley View	Cortlandt
Quaker Ridge Rd @ Applebee Farm Rd	Cortlandt
Red Mill Rd @ MacArthur Blvd	Cortlandt
Red Mill Rd @ Trolley Rd	Cortlandt
Spring Valley Rd @ Bethea Dr	Cortlandt
Sprout Brook Rd @ Strang Ln	Cortlandt
Teatown Rd @ Quaker Ridge Rd	Cortlandt
US-6 / Main St @ Baker St	Cortlandt
US-6 / Main St @ Locust Ave	Cortlandt
US-9 / Albany Post Rd @ Jack Rd	Cortlandt
Washington St @ Pamela Rd	Cortlandt
Washington St @ Chester Ct	Cortlandt
Westbrook Dr @ Oregon Rd	Cortlandt
Westbrook Dr @ Laurel Dr	Cortlandt
Westbrook Dr @ Fawn Ridge Dr	Cortlandt
Westbrook Dr @ Cynthia Rd	Cortlandt
Benedict Blvd @ S Riverside Ave	Croton

Cleveland Dr @ Roundabout Cleveland Dr @ Oneida Ave Croton Croton Croton

Stop Location	Community
Cleveland Dr @ Olcott Ave	Croton
Cleveland Dr @ Old Post Rd	Croton
Grand St @ NY-129 / Maple St	Croton
Lounsbury Rd @ Giglio Ct	Croton
S. Mt. Airy Rd @ Riverview Trail	Croton
NY-129 / Maple St @ Old Post Rd	Croton
NY-9A / S Riverside Ave @ Farrington Rd	Croton
NY-9A / S Riverside Ave @ Prospect Pl	Croton
NY-9A / S Riverside Ave @ Wolf Rd	Croton
NY-9A / S Riverside Ave @ Old Post Rd	Croton
NY-9A / S Riverside Ave @ Scenic Drive W /	Custou
Warren Rd	Croton
NY-9A / S Riverside Ave @ Skyview Nursing Home	Croton
NY-129 / Maple St @ Olcott Ave	Croton
NY-9A / S Riverside Ave @ Grand St	Croton
NY-9A / S Riverside Ave @ Brook St	Croton
Wood St @ NY-129 / Grand St	Croton
Kings Ferry Rd @ NY-9A / Albany Post Rd	Montrose
Kings Ferry Rd @ Henning Dr	Montrose
Kings Ferry Rd @ Bannon Ave	Montrose
NY-9A / Albany Post Rd @ Dutch St	Montrose
Washington St @ Pine Ln	Montrose
Washington St @ Montrose Station Rd	Montrose
Alapartus Rd @ Alapartus Cir	New Castle
Campfire Rd @ Cabin Ridge Rd	New Castle
Campfire Rd @ Hardscrabble Rd	New Castle
Glendale Rd @ Spring Valley Rd	New Castle
Glendale Rd @ Dawning Ln	New Castle
Hardscrabble Rd @ Douglas Rd	New Castle
NY-133 @ Station Pl	New Castle
NY-100 @ Shingle House Rd / Millwood Rd	New Castle
NY-100 @ Ledgewood Commons	New Castle
NY-100 @ Glenwood Rd	New Castle
NY-133 / Somerstown Rd @ Edgewood Rd	New Castle
NY-133 / Somerstown Rd @ Vales Ln	New Castle
NY-120 / Millwood Rd @ Hilltop Circle	New Castle
NY-133 / Millwood Rd @ W Orchard Rd	New Castle
NY-100 @ Inningwood Rd	New Castle
NY-133 / Millwood Rd @ Seven Bridges Rd	New Castle
Pinesbridge Rd @ Grace Ln	New Castle
Pinesbridge Rd @ Apple Farm Rd	New Castle
Pinesbridge Rd @ Ichabod Ln / Twin Ridges Rd	New Castle
Pinesbridge Rd @ Lakeview Rd	New Castle
Pinesbridge Rd @ Shingle House Rd	New Castle
Saw Mill River Rd @ N State Rd	New Castle
Croton Ave @ Belle Ave	Ossining
Hawkes Ave @ Hunter Ln	Ossining
Old Albany Post Rd @ Samstag Ave / Stanley Ave	Ossining
Van Cortlandt Ave	Ossining
NY-133 / Croton Ave @ Clinton Ave	Ossining
NY-133 / Croton Ave @ Prospect Ave	Ossining
NY-133 / Croton Ave @ Sutton Pl / Sherman Pl	Ossining
NY-134 / Croton Dam Rd @ NY-134 / Kitchawan State Rd	Ossining
NY-133 / Croton Ave @ Linden Ave	Ossining
NY-9A @ Stormytown Rd	Ossining

Stop Location

Community

	commun
Ossining Public Library	Ossining
Pleasantville Rd @ Orchard Rd	Ossining
Quaker Bridge Rd @ Waterview Dr	Ossining
Ramapo Rd @ Croton Ave / NY -133	Ossining
Ryder Ave @ N State Rd	Ossining
Somerstown Rd @ Cooper Dr	Ossining
Somerstown Rd @ Brookside Ln	Ossining
Spring St @ Lafayette Ave State St @ James St	Ossining Ossining
State St @ South St	Ossining
State St @ St. Paul Pl	Ossining
State St @ William St	Ossining
US-9 / Albany Post Rd @ James St	Ossining
US-9 / Albany Post Rd @ Rockledge Ave	Ossining
US-9 / Albany Post Rd @ Waller Ave	Ossining
US-9 / Albany Post Rd @ Audobon Dr	Ossining
US-9 / Albany Post Rd @ Yates Ave	Ossining
US-9 / Albany Post Rd @ NY-133 / Croton Ave	Ossining
US-9 / Albany Post Rd @ James St	Ossining
US-9 / Albany Post Rd @ Geneva Rd	Ossining
US-9 / Albany Post Rd @ Cedar Ln	Ossining
US-9 / Albany Post Rd @ Washington Ave	Ossining
US-9 / Albany Post Rd @ Arcadian Shopping Center	Ossining
US-9 / Albany Post Rd @ Mystic River Dr	Ossining
US-9 / Albany Post Rd @ Piping Rock Dr	Ossining
US-9 / Albany Post Rd @ Montgomery St /	Ossining
Kitchawan State Rd Washington Ave @ Spring St	Ossining Ossining
	Ossining
Central Ave @ S Water St	Peekskill
Lower South St @ Welcher Ave	Peekskill
Lower South St @ Louisa St	Peekskill
Maple Ave @ Chapel Hill Dr	Peekskill
N Division St @ Orchard Ave N Division St @ Parkway Pl	Peekskill Peekskill
NY-35 / US-202 / Crompond Rd @ Woodbrook Rd	Peekskill
NY-35 / US-202 / Crompond Rd @ Villa in the Woods	
Oregon Rd @ Hampton Oaks Shopping Center	Peekskill
Peekskill Railroad Station	Peekskill
South St @ Union Ave	Peekskill
US-6 / Main St @ Benefield Blvd	Peekskill
US-6 / Main St @ Charles St	Peekskill
US-6 / Main St @ Dayton Ln	Peekskill
US-6 / Main St @ Bank St	Peekskill
US-6 / Main St @ N Broad St	Peekskill
US-6 / Main St @ Hamilton Ave	Peekskill
US-6 / Main St @ West Ledge Health Center	Peekskill
Washington St @ Hudson Ave	Peekskill
Washington St @ Bay St	Peekskill
Washington St @ Franklin St	Peekskill
Washington St @ Maplewood Ave	Peekskill
Washington St @ Welcher Ave	Peekskill
Washington St @ Woodlawn Ave	Peekskill
Welcher Ave @ Wood St	Peekskill
Bedell Rd @ Mekeel St	Somers
Granite Springs Rd @ Hilltop Dr	Somers
Mahopac Ave @ Arden Dr / Watergate Dr	Somers
Mahopac Ave @ Amawalk Ave	Somers

Stop Location	Community
Mahopac Ave @ Granite Springs Rd	Somers
Mahopac Ave @ Stonewall Dr	Somers
Moseman Ave @ Pines Bridge Rd	Somers
Pines Bridge Rd @ Moseman Ave / Mekeel St	Somers
NY-118 / Tomahawk St @ Meadow Park Rd	Somers
NY-118 / Tomahawk St @ Mohawk Ln	Somers
NY-118 / US-202 / Tomahawk St @ Granite Springs Rd	Somers
Wood St @ NY-35 / US-202 / Amawalk Rd	Somers
US-6 / Birdsall Rd @ Mahopac Ave	Somers
Wood St @ Hageman Ct	Somers
Kings Ferry Rd @ Coachlight Square	Verplanck
Westchester Ave @ 14th St	Verplanck
Westchester Ave @ 14th St Baldwin Rd @ Mohansic Ave E Birdsall Dr @ Birdsall Dr Blinn Rd @ Journeys End Rd Blinn Rd @ Spring Valley Rd Broad St @ NY-35 / US-202 / Saw Mill River Rd Broad St @ Sara Ct / Loder Rd Broad St @ Whippoorwill Rd Chadeayne Rd @ Pines Bridge Rd Commerce St @ Downing Dr Crow Hill Rd @ Crow Hill Crest Curry St @ Juniper Dr Curry St @ Juniper Dr Curry St @ Tulip Dr Curry St @ Somerston Rd Curry St @ Weatherby St Curry St @ Weatherby St Curry St @ Weskora Rd Douglas Dr @ Emerson Ct E Main St @ Algonquin St E Main St @ Coach and Four Apartments E Main St @ Coach and Four Apartments E Main St @ Coaper St E Main St @ John C. Hart Memorial Library E Main St @ John C. Hart Memorial Library E Main St @ Stonegate Rd E Main St @ Stonegate Rd E Main St @ Stonegate Rd Gomer St @ Granite Springs Rd Gomer St @ California Rd Hanover St @ Moseman Rd Hanover St @ California Rd Hanover St @ Butler Ct Hill Blvd @ Lee Rd Hill Blvd @ Lee Rd Hill Blvd @ Village Rd Hunter Brook Rd @ Baptist Church Rd	Verplanck Yorktown
Hunter Brook Rd @ Jacob Rd	Yorktown
Illington Rd @ Estates Dr	Yorktown
Lee Rd @ Strang Blvd	Yorktown
Lexington Ave @ Dyckman Dr	Yorktown
Lexington Ave @ Townsend Rd / Amaoza Rd	Yorktown

Stop Location

Community

	Commu
Mohansic Ave @ White Hill Rd	Yorktown
Mohegan Ave @ Christine Rd	Yorktown
NY-35 / US-202 / Crompond Rd @ Lexington Ave	Yorktown
NY-35 / US-202 / Crompond Rd @ Garden Ln	Yorktown
NY-35 / US-202 / Crompond Rd @ Granite Springs Rd	Yorktown
NY-35 / US-202 / Crompond Rd @ Mohansic Ave	Yorktown
NY-35 / US-202 / Crompond Rd @ Pine Grove Ct	Yorktown
NY-35 / US-202 / Crompond Rd @ NY-132 /	
Old Yorktown Rd	Yorktown
NY-35 / US-202 / Crompond Rd @ Strang Blvd	Yorktown
NY-35 / US-202 / Crompond Rd @ Yorktown Police	
Dept / Yorktown United Methodist Church	Yorktown
NY-35 / US-202 / Saw Mill River Rd @ Maple Hill St	Yorktown
NY-35 / US-202 / Crompond Rd @ Veterans Rd	Yorktown
NY100 @ Crow Hill Rd	Yorktown
NY-100 @ Seven Bridges Rd	Yorktown
NY-100 @ Travelers Rest	Yorktown
NY-118 @ Underhill Ave	Yorktown
NY-118 / Saw Mill River Rd @ Old Country Way	Yorktown
NY-118 / Saw Mill River Rd @ Revere Dr	Yorktown
NY-118 / Saw Mill River Rd @ Croton Heights Rd	Yorktown
NY-118 / Saw Mill River Rd @ Birdsall Dr	Yorktown
NY-118 / Saw Mill River Rd @ Hanover St	Yorktown
NY-132 / Old Yorktown Rd @ Cecile Dr	Yorktown
NY-132 / Old Yorktown Rd @ London Rd	Yorktown
NY-132 / Old Yorktown Rd @ Meadowcrest	Yorktown
NY-132 / Old Yorktown Rd @ Moreland St	Yorktown
NY-134 / Kitchawan Rd @ Aqueduct Rd	Yorktown
NY-134 / Kitchawan Rd @ Chadeayne Rd	Yorktown
NY-129 / Yorktown Rd @ Hayes Dr	Yorktown
NY-132 / Old Yorktown Rd @ Strang Blvd	Yorktown
NY-132 / Old Yorktown Rd @ Westminster Rd	Yorktown
NY-132 / Old Yorktown Rd @ Wren Pl	Yorktown
Ridge St @ Sultana Dr	Yorktown
Strawberry Rd @ Foothill St	Yorktown
Somerston Rd @ Deerhaunt St	Yorktown
Somerston Rd @ Gomer St	Yorktown
Spring Valley Rd @ Kitchawan Rd	Yorktown
Stoney St @ Sunny Ridge Rd	Yorktown
Stoney St @ Judy Rd	Yorktown
Stoney St @ Phoenix Academy	Yorktown
Stoney St @ Winding Ct	Yorktown
Strawberry Rd @ Briarhill St	Yorktown
Underhill Ave @ Baldwin Rd	Yorktown
Underhill Ave @ Commerce St	Yorktown
Underhill Ave @ Heights Dr	Yorktown
Underhill Ave @ Glenrock St	Yorktown
US-6 / Main St @ Mohegan Ave / Lakeland St	Yorktown
US-6 / Main St @ Mountain Brook Rd	Yorktown
	101100001

What about facilities such as hospitals, nursing homes and correctional facilities?

Hospitals, nursing homes and other facilities within ten miles of Indian Point have emergency plans to keep their residents safe, including provisions for transporting residents to host facilities.

If you have a family member in a facility and require information about their emergency planning initiatives, please contact the facility administrator.

What about people with disabilities?

If you have a disability, such as mobility impairment, visual impairment or are hard-of-hearing or deaf or need specialized transportation or equipment, prepare an emergency plan with family, friends or neighbors. If needed, the County in cooperation with your municipality can assist in making special arrangements for you.

Special Needs Registry program

If you have limited mobility or special medical need, apply for the County's Special Needs Registry program for assistance in emergency planning.

- Dial 2-1-1 on your phone and a trained United Way specialist can process the application for you, or
- If you experience a problem connecting to 2-1-1 call the toll-free number at 1 (800) 899-1479
- Visit www.westchestergov.com/specialneeds, and complete an online application.

For deaf, hard-of-hearing, deaf-blind and speech impaired – TTY & NY Relay

In case of emergency, TTY users should call TTY equipped 911 Emergency Communication Center in Westchester County. The 9-1-1 dispatchers have TTY equipment and are trained to respond to all needs of people in Westchester County including those who are hard-of-hearing or deaf.

If you use a TTY and cannot obtain emergency service via 9-1-1, you may dial 7-1-1 to access the 7-1-1 (NY Relay) service. Advise the Relay Operator that you have an emergency situation. However, it may take longer to obtain assistance using 7-1-1 (NY Relay).

7-1-1 (NY Relay) is NOT a substitute for 9-1-1 for persons with disabilities.

What about pets and livestock?

If you are directed to evacuate, you will want to take your pets with you. Pets are not permitted in Reception Centers or temporary shelters (except for service animals such as seeing-eye dogs). Pet owners are encouraged to explore alternatives for their pets, such as boarding kennels, friends or relatives outside the ten-mile area.

If you have livestock or agricultural products, useful information is available from the New York State Department of Agriculture website www.agriculture.ny.gov or call 1-800-554-4501 or call your local Cooperative Extension Office.

Pet owners should plan to bring their own supplies, including food, leashes, cages and carriers, etc. Locations where services may be available may be provided via the news media if evacuation is recommended. Pet owners are highly encouraged to make preparations in advance should you ever need to evacuate.

Leave No Animal Behind

- Arrange with friends or relatives to provide temporary shelter for you and/or your pets.
- Make a list of pet-friendly hotels and motels outside your area. (You can look them up online at www.petfriendlytravel.com or www.petswelcome.com)
- Ask your veterinarian and boarding facilities if they provide emergency care and boarding during a disaster. (Also identify an alternate veterinarian or boarding facility outside the ten mile area.)

Identify all your pets:

- Microchip your pet
- Make sure your pet is wearing a collar or harness with identifying tags on it. Include your phone number and an alternate phone number of someone outside your area
- Put leg bands on all birds and ID tags on all pocket-pet cages

Contacts for Further Information

Emergency Planning and Radiation Information:

U.S. Nuclear Regulatory Commission www.nrc.gov

Federal Emergency Management Agency www.fema.gov

NYS Office of Emergency Management www.dhses.ny.gov/oem

> NYS Department of Health www.health.ny.gov

> > American Red Cross www.redcross.org

Westchester County www.westchestergov.com

Rockland County www.rocklandipready.com

Orange County www.orangecountygov.com

Putnam County www.putnamcountyny.com

Joint Information Center www.alert.ny.gov/indian-point

Indian Point Energy Center www.safesecurevital.com

For non-emergency information call:

Westchester County Office of Emergency Management 914-864-5450 Rockland County Office of Fire

and Emergency Services 845-364-8800

Orange County Department of Emergency Services 845-615-0400

Putnam County Bureau of Emergency Services 845-808-4000

New York State Disaster Preparedness Commission 518-292-2311

My Emergency Plan

Keep a copy of your emergency plan information in your car, briefcase or purse. Photocopy as needed for additional family members.

Emergency Alert System (EAS)	stations:
AM radio	
FM radio	
TV	
Reception Center	
Recommended route to get to	my Reception Center is
Emergency bus stop is located	at
Child's name	School Reception Center
My family's KI is stored at	
Expiration Date:	
Emergency contact phone num	ber
Emergency contact phone nam	
Meeting place	
Phone	

Areas in the Indian Point **Planning Zone and their General Population Reception Centers**

Check the map or log on to https:// emergencyservices.westchestergov.com/ indian-point and enter your address to determine your Area

Areas in the Indian Point Emergency Planning Zone	Reception Center
Village of Buchanan This includes all areas within the municipal boundaries of the Village of Buchanan	Westchester Comm. College Gym 75 Grasslands Road (Rte. 100), Valhalla, NY
Village of Croton-on-Hudson This includes all areas within the municipal boundaries of the Village of Croton-on-Hudson	Westchester Comm. College Gym 75 Grasslands Road (Rte. 100), Valhalla, NY
Montrose (Cortlandt) This includes all areas within the municipal boundaries of the Town of Cortlandt known as Montrose	Westchester Comm. College Gym 75 Grasslands Road (Rte. 100), Valhalla, NY
City of Peekskill This includes all areas within the municipal boundaries of the City of Peekskill	Westchester Comm. College Gym 75 Grasslands Road (Rte. 100), Valhalla, NY
Verplanck (Cortlandt) This includes all areas within the municipal boundaries of the Town of Cortlandt known as Verplanck	Westchester Comm. College Gym 75 Grasslands Road (Rte. 100), Valhalla, NY
Town of New Castle (West of Hardscrabble Rd) This includes all areas within the municipal boundaries of theTown of New Castle that are west of Millwood Road and W. of Hardscrabble Road, including Millwood	Westchester Comm. College Gym 75 Grasslands Road (Rte. 100), Valhalla, NY
Village of Briarcliff Manor This includes all areas within the municipal boundaries of the Village of Briarcliff Manor, including Scarborough	Westchester Comm. College Gym 75 Grasslands Road (Rte. 100), Valhalla, NY
Town of Cortlandt This includes all areas within the municipal boundaries of the Town of Cortlandt, excluding the Village of Croton-on-Hudson	Harrison High School 255 Union Avenue, Harrison, NY B
Town of Yorktown This includes all areas within the municipal boundaries of the Town of Yorktown	Fox Lane High School 632 South Bedford Road (Route 172) Bedford, NY
Town of Somers (West of Rt 118) This includes all areas within the municipal boundaries of the Town of Somers that are west of Route 118/Tomahawk Street	Fox Lane High School 632 South Bedford Road (Rt. 172) Bedford, NY
Town and Village of Ossining This includes all areas within the municipal boundaries of both the Town of Ossining and the Village of Ossining	Ardsley Middle School 700 Ashford Avenue, Ardsley, NY D

School Reception Centers

If students and school personnel must be relocated as a precautionary measure, or evacuated immediately for their safety, busses will take them to School Reception Centers. The listing shows the School Reception Center (SRC) to which students from each school would be taken.

School

School Reception Center

Briarcliff Manor Union Free School District

Briarcliff High School Briarcliff Middle School Congregation Sons of Israel Religious School Todd Elementary School



Pace University – Pleasantville Campus Health & Fitness Center 861 Bedford Road Pleasantville, NY 10570

Chappaqua Central School District

Westorchard Elementary School Seven Bridges Middle School

7

22

Horace Greeley High School 70 Roaring Brook Road Chappaqua, NY 10514

Westchester Community

College Student Center

75 Grasslands Road

Valhalla, NY 10595

Croton-Harmon School District

Carrie E. Tompkins Elementary School Croton-Harmon High School Pierre Van Cortlandt Middle School Temple Israel of North Westchester

Hendrick Hudson School District

Blue Mountain Middle School Buchanan-Verplanck Elementary School Frank G. Lindsey Elementary School Furnace Woods Elementary School Hendrick Hudson High School Mount Airy Montessori Ohr Hamier Seminary

Lakeland Central School District

Benjamin Franklin Elementary School George Washington Elementary School Lakeland-Copper Beech Middle School Lakeland High School Lincoln-Titus Elementary School Thomas Jefferson Elementary School Van Cortlandtville Elementary School Walter Panas High School St. Columbanus Elementary School

St. Elizabeth Ann Seton School

11

Manhattanville College 2900 Purchase Street Purchase, NY 10577



SUNY Purchase 735 Anderson Hill Road Purchase, NY 10577

21

Valhalla Middle School/ High School 300 Columbus Ave. Valhalla, NY 10595



Bruno Ponterio Ridge Street School 390 North Ridge St. Rye Brook, NY 10573

Ossining Union Free School District

Ossining High School St. Augustine's School

3

Dobbs Ferry Middle School/ High School 505 Broadway Dobbs Ferry, NY 10522

School	School Reception Center
Anne M. Dorner Middle School Brookside Elementary School	Mercy College 555 Broadway Dobbs Ferry, NY 10522
Claremont Elementary School Clear View School Park Early Childhood Center Roosevelt School	Ardsley High School 300 Farm Road Ardsley, NY 10502
Peekskill City School District	
Woodside Elementary School 10	Lee F. Jackson (Juniper Hill) Elementary School 2 Saratoga Road White Plains, NY 10607
Peekskill High School 23	Woodlands Middle School/ High School 475 West Hartsdale Ave. Hartsdale, NY 10530
Hillcrest Elementary School Peekskill Middle School	Richard J. Bailey Middle School 33 West Hillside Ave. White Plains, NY 10607
Oakside Elementary School Uriah Hill Elementary School	Highview Elementary School 200 North Central Ave. Hartsdale, NY 10530

Putnam/Northern Westchester Board of Cooperative Educational Services (BOCES)

Fox Meadow Campus Pinesbridge School Walden School Yorktown Heights Center



North Salem High School/Middle School 230 June Rd. North Salem, NY 10560


Somers Central School District

No public or private schools are located in the emergency planning zone.



Pequenakonck Elementary School 173 June Road North Salem, NY 10560

Yorktown Central School District



Emergency Supplies Checklist

Review the checklist for items you may want to have on hand if you are instructed to Shelter-In-Place or Evacuate. Check the items you may need, and add any special items that are not listed. If you need help finding a place to stay during an evacuation, people staffing the Reception Centers will help you.

MEDICAL ITEMS

- Medicines
- Prescription information (doctor, name of medicine, name of pharmacy)
- Eyeglasses or contacts
- Dentures
- Special diet foods
- •

BABY SUPPLIES

- Baby food
- Formula
- Diapers/baby wipes
- Toys
- **D**_____

CLOTHING

- Clothes for three days
- Shoes

PERSONAL HYGIENE ITEMS

- Shaving items
- Soaps
- Toothbrush/toothpaste
- Sanitary items
- •

IDENTIFICATION AND IMPORTANT PAPERS

- Drivers license
- Current photos of your children

BEDDING

- Two blankets per person or sleeping bags

MISCELLANEOUS

- Portable radio with spare batteries
- Flashlights with extra batteries
- KI-potassium iodide tablets
- Important phone numbers
- This planning booklet
- Bottled water
- Medical insurance card
- Mobile charging device

OTHER EMERGENCY ITEMS

PERSONAL HYGIENE ITEMS	•
Shaving items	
🖵 Soaps	
Toothbrush/toothpaste	
Sanitary items	
•	
•	
-	

MONEY

- Cash
- Checkbook
- Credit cards
- •
- •

How are emergencies at nuclear power plants classified?



The federal government established four classifications for emergencies at nuclear power plants. In order from the least to most serious, they are:

> An **UNUSUAL EVENT** indicates a potential problem with the operation of the plant. Officials are notified, but no public action is necessary.

> An ALERT indicates an event that could reduce the plant's level of safety. Any release of radioactivity would be a small fraction of the federal guidelines. Residents should monitor the situation on television or radio.

> A SITE AREA EMERGENCY indicates a problem that substantially reduces the plant's level of safety. Releases of radioactivity outside the plant site would not be expected to exceed federal guidelines. Residents should monitor the situation on television or radio.

> A GENERAL EMERGENCY indicates a problem affecting safety systems in the plant that could lead to a release of radiation that would exceed the federal guidelines outside the plant. Protective actions may be ordered for some areas. Residents should monitor the situation on television or radio.

